

#### Community Support During Disasters- A Review of Disaster Pattern in the Bigu Rural Municipality of Dolakha District and their Management

Article by Amit Chakarwarty MBA, Management, Texila American University E-mail: amit.chakarwarty@gmail.com

#### Abstract

In this research, I am focusing to identify the causes of disaster occurrences and the coping mechanism of the vulnerable community. This research will cover the action plan of preparedness and community capacity for disaster management. Nepal is one of the most disaster-prone countries of the world due to complex geophysical condition and poor socio-economic situation. The country is facing various types of natural disasters like: flood, landslide, fire, earthquake, windstorm, hailstorm, lightning, glacier lake outburst flood, drought, epidemic, avalanche and so on. Further it is also exposed to various types of natural disasters due to rugged and steep topography, extreme weather events, and fragile geological conditions.

The key research question is the analysis of the community's resilience to the frequent natural and man-made disasters. This will include understanding of: the *(n-situ'coping ways of the community within their families as a unit and the preparedness measures that they have and how do they act when disaster occurs. The research will further investigate and analyse the patterns of the disasters in the study area, the impact of the past disasters on the community and the landscape.* 

These actions will help in framing the project narrative describing the disaster patterns, impacts, community coping mechanisms incl. preparedness and mitigation measures. Key Words: Hazard, Vulnerability, Capacity, Disaster, Risk, Mitigation

#### Nepal - scenario of disaster management

Nepal is one of the most disaster-prone countries of the world due to its complex geophysical condition and poor socio-economic situation. The country is facing various types of natural disasters like: flood, landslide, fire, earthquake, windstorm, hailstorm, lightning, glacier lake outburst flood, drought, epidemic, avalanche and so on. Further it is also exposed to various types of natural disasters due to rugged and steep topography, extreme weather events, and fragile geological conditions. Nepal's vulnerability to disasters is compounded by rapid population growth, and development of haphazard and unplanned settlements. The rural houses are built mostly with the wood and thatched roofs and are hence very weak and majority of them remain highly vulnerable to disasters such as fire hazards, earthquakes, landslides, and floods. The disaster occurs almost every year in one or the other part of the country.<sup>1</sup>

Thousands of families every year become homeless due to natural disasters and most of these are poor families as they usually live in the disaster-prone areas due to socio economic conditions and the repressive caste system. It is obvious that they are more victimized as they are in un planned settlements in the hazard/risk affected area with minimal preventive measures (using poor construction materials), haphazard use of land for agriculture and other activities.

Large tracts of the rural areas are often inhabited by low income earning communities dependent upon agriculture, livestock, daily wage, forest products, small business, and service for their livelihoods. Once the disaster occurs, these extremely vulnerable people are mere dependents (for a long time) on external aid in absence of community safety nets and weak government infrastructure and support systems.

The types of natural and human induced hazards in Nepal, drawn from the active dataset (table 1) maintained by MoHA<sup>ii</sup>, covering a period of 45 years (1971 to 2015) tells us that a total of 22,373 disaster events have been recorded during this period. This works out to an average annual exposure to 500 events of disaster<sup>iii</sup>.



Hazard Type	No. of	No. of	No. of	No. of	No of	No. of
	death	persons	persons	bersons houses		incidents
		missing injured damaged or		families		
		_	-	destroyed		
Epidemic	16,564		43,076		512,970	3,448
Earthquake	9,771		29,142	982,855	890,995	175
Landslide	4,832	165	1,727	32,819	556,774	3,012
Flood	4,344	6	527	215,427	3,702,942	3,720
Fire	1,541		1,379	83,527	256,445	7,187
Thunderbolt	1,502	129	2,444	952	6,880	1,505
Cold wave	515		83		2,393	390
Snowstorm	87	7	7			5
Avalanche	16	3	2			2
Wind storm						16
Hailstones				6	2,608	17
Heavy rainfall				4	5	3
Others*	1,092			15,323		2,892
Total	40,264	310	78,383	1,330, 913	5,932,	22,372
					012	
The category 'oth	her' repres	ents unident	ified events d	and was recorde	d till 2013	
Source: AMCDR	RR 2016, No	epal Disaste	r Report <sup>ivv</sup>			

 Table 1. Major hazards in nepal: loss and damage (1971-2015)

#### **Rationale of the study**

Nepal has been classified by the World Bank 2015 as one of the 'hot- spot' countries in the world with high risk for multi-hazard and disasters. Accordingly, "Nepal is ranked as 11th at most risk country in the world in terms of its vulnerability to earthquake, 30th with respect to floods and ranked 4th at risk of climate change induced disasters, making it the 20th most disaster-prone country among 198 countries in the world" (UNDP/BCPR, 2004). According to "National Strategy for Disaster Risk Management in Nepal 2009" of the Ministry of Home Affairs (MoHA), Nepal suffers a loss of about 1000 people's life every year due to natural hazards, and a direct loss of an average of nearly 1208 million Nepali rupees per year. Every year millions of national and international expenditures are spent on disaster response activities, which absorbed a great deal of resources which would normally be allocated for well-grounded national development efforts.

Nepal is one of the most disaster-prone countries of the world due to complex geophysical condition and poor socio-economic situation. The country is facing various types of natural disasters like: flood, landslide, fire, earthquake, windstorm, hailstorm, lightning, glacier lake outburst flood, drought, epidemic, avalanche and so on. Further it is also exposed to various types of natural disasters due to rugged and steep topography, extreme weather events, and fragile geological conditions.

The key research question is the analysis of the community's resilience to the frequent natural and man-made disasters. This will include understanding of:

a) The in-situ' coping ways of the community within their families as a unit and

b) The preparedness measures that they have and how do they act when disaster occurs

the research will further investigate and analyse the patterns of the disasters in the study area, the impact of the past disasters on the community and the landscape.

These actions will help in framing the project narrative describing the disaster patterns, impacts, community coping mechanisms incl. preparedness and mitigation measures.

#### **Review of literature**

Until the 1970s, disasters were understood as synonymous with natural hazards/events such as earthquakes, windstorms, floods and landslides. The magnitude of a disaster was considered to be a function of the magnitude of the hazard. For instance, earthquakes and windstorms are not avoidable;

the emphasis of national governments and the international community, therefore, was mainly on a reactive approach of responding to the events (disasters) and in the best of cases, preparing for them, with an assumption that disasters are inevitable to be dealt only with response actions. vi But, from the 1970s onwards, and with the start of million decades from 2000s, especially following the Hyogo Framework of Action (HFA), it has been established that disasters are intimately connected to the processes of human development. Natural hazards like windstorm, floods and earthquakes, however intense, inevitable or unpredictable, translate to disasters only to the extent that the society is unprepared to respond and unable to cope (which reflects the state of their vulnerability) and consequently, severely affected. In other words, there is nothing natural about disaster; it is the outcome of human inaction or lack of appropriate action in development (World Bank). So, there is now a new paradigm shift that natural hazards themselves do not necessarily lead to disasters. Natural hazards are triggering disaster events, but that for a hazard to become a disaster, it has to affect vulnerable people. If people can be made less vulnerable, or non-vulnerable, then a hazard may still occur, but need not produce a disaster. It is now recognized that disaster risks (physical, social, and economic) unmanaged (or mismanaged) for a long-time lead to occurrence of disasters. The possibility that a disaster might or might not occur will depend on whether those risks are adequately managed or not. Disasters are the results of ill-planned and un-planned development. Even the occurrence of recent climatic abnormality attributed to global climate change is traced to human activities as the emission of unmanaged and extremely high greenhouse gases (CO2, methane...). Looking at disaster from this perspective, the management of the emergency (response) itself ceases to be a priority.

As such disasters result from the combination of hazards, conditions of vulnerabilities that are usually accumulate over time, and insufficient capacity or measures to reduce the potential damages. This is reflected in a simple empirical formula:

<sup>vii</sup>Disaster risk: <u>Hazard x Vulnerability</u>

Capacity

Since little can be done to reduce the occurrence and intensity of most natural hazards, actions and activities should focus on reducing existing and future vulnerabilities to damage and loss. This clearly establishes that reducing vulnerabilities is the key to disaster risk reduction which should be acted upon as the integral component during the development phase of the program. It is not to be left upon for action by humanitarian actors in the aftermath of a disaster.

Disaster Management	Disaster Risk Management
Reactive Approach	Proactive Approach
Disaster is natural, same as Hazard	Disaster is not hazard, but correlated with
	vulnerability
Relief/Response Focus as 1 <sup>st</sup> priority	Disaster Risk Reduction (DRR) as the
	primary focus, disaster response
	secondary
Disaster normally seen as separate issue	DRR integral component of development
from development	
Disaster management seen as the	Disaster/DRR- responsibility of
responsibility of humanitarian actors	development actors- right development
	approach
Disasters impede development	DRR sustains development gains,
gains/Disaster response does not address	minimize or prevents impact of disaster
the root causes of disasters	addressing the root cause of vulnerability
Large scale funding requirement-with	Cost effective and Small-scale funding
separate fund allocation out of	required as integral component of
development budget to address disasters	development budget to guide proper
response	development practice to reduce
	vulnerability

Table 2. Paradigm shift from disaster management to disaster risk management

Disaster response focus entails continues	Disaster Risk Reduction/Disaster Risk
focus on humanitarian action, less focus	Management contributes to protection of
on vulnerability reduction and hence does	life and livelihood of population by
not alter much the status quo of	ensuring the continuity of services even in
vulnerability population (continues loss of	the situation of hazards.
life and property)	
More focus on bringing status to normal	Focus more on sustainable development
conditions (MDG)	outcomes (SDG) with resilience
	community development approach
Source: IFRC <sup>viii</sup>	

It is a concept applied in an integrated approach towards a disaster event in which the management cycle can be carried out through a sequence of activities/ phases, each being responsible or designed to address a specific type of intervention. Disaster risk management as an action to cope with disasters could refer to any purposive undertakings before, during and after disaster occurrence as a cycle with different phases, from preparedness through response, from prevention, mitigation and readiness through relief, recovery and rehabilitation. The disaster risk management is pivotal because of its ability to promote the holistic approach to disaster risk management and to demonstrate the relationship of disasters and development.

The relationship between disaster and development as a cycle reinforces the fact that disasters, however inevitable, could be managed through adequate planning and preparedness for response. Disaster risk management cycle on prevention, mitigation and preparedness comprises the development portion, while relief and recovery comprise the humanitarian assistance portion with preparedness linking both types of efforts. Thus, the disaster risk management cycle consists of four phases: Prevention/Mitigation and Preparedness in the pre-disaster stage, and Response as well as Rehabilitation/Reconstruction in post-disaster stage. The two stages to disaster risk management: pre-disaster and post-disaster phases are illustrated in DRM Cycle in detail below.

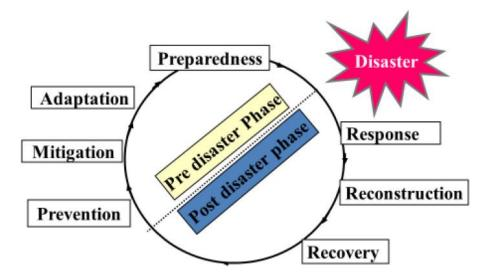


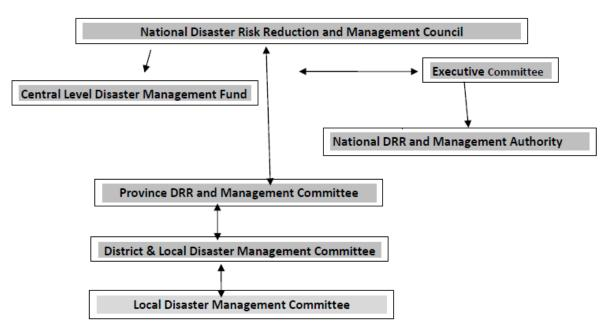
Figure 1. Disaster risk management cycle

**Pre-disaster phase:** It covers Risk Identification, Prevention, Mitigation, Adaptation and Preparedness measures undertaken to reduce the disaster risks associated with potential hazards to prevent or minimize the adverse impact on human and property losses caused by a disaster. The intention of **preparedness** is to prevent or minimize the losses and damage in case of a disaster. Preparedness denotes the post disaster phase of disaster risk management cycle.

**Post disaster phase:** It covers Response, Recovery and Reconstruction actions taken in response to a disaster with a purpose to achieve early recovery and rehabilitation of affected people and communities. The **Response** includes the search and rescue; fulfilling basic humanitarian needs of the

affected communities and other humanitarian actions. Recovery starts after the immediate threat to human life has subsided. The immediate goal of the recovery is to bring the affected area back to some degree of normalcy and to a situation which should be better than before the disaster, following "Build Back Better" principle of humanitarian assistance.

As per the government structure on Disaster Management Act, the national disaster relief structure is like this:



#### Disaster risk reduction & management organogram

Figure 2. New structure of disaster risk management committee

#### Methodology of study

#### Study area

Dolakha, often known as Dolkha or Dholkha, a part of Province No. 3, is one of the seventy-seven districts of Nepal. The district, with Charikot as its district headquarters, covers an area of 2,191 km<sup>2</sup> and has a population of 204,229 in 2001 and 186,557 in 2011. It is a district with a strong religious affiliation and popular amongst most Nepalese for the temple of Bhimeshawor. Dolakha has the districts of Solukhumbu and Ramechhap to the east, Ramechhap and Sindhupalchok to the south, Sindhupalchok to the west and Tibet to the north.

Dolakha's lowest elevation point is Sital at 723 m, whereas Mt. Gauri Shankar is the area's highest peak at 7134 m above sea level. The easy accessibility from Kathmandu by road makes it a natural choice for trekkers who would rather avoid the unpredictable nature of flights to Lukla or Jomsom. The variety of length of these treks also allows a traveller with only limited time to experience true and untouched Nepal. The 2nd earthquake of 6.8 rector on 12th May, 2015 it's epicentre in Sunkhani Village Development Committee of Dolakha district.

Bigu Rural Municipality is located in the northern belt of Dolakha district with covering area of Alampu, Bigu, Bulung, Chilankha, Khopachangu, Laduk and Oranga (Previous Village Development)<sup>ix</sup>. The total Population of 18595 out of them 9,632 females and 8960 male population.

The research is conducted in Alampu. Alampu is located within Bigu Rural Municipality adjoing with Tibet in northern, Chilankha and Lamabagar in east and Bigu in south part. As per census 2011, total population is 1,803 and 685 HHs. Alampu is highly prone area for natural and made-made disasters i.e. landslides, fire, cold wave, heavy rainfall, earthquake etc. Every year 5-10 people were killed with natural disasters. The houses were constructed through stone mud mortar with stone plate roofing.

	Dolakha	Alampu	Additional Details
Demographics	·	÷	
Total Population	43,198	685	Census 2011
Total Population	2,04,229	1,803	Census 2011
Female	1,04,266	939	Census 2011
Male	99,963	864	Census 2011
Expected Family Member	4.73	2.63	Census 2011
Population Increasing	1.65	1.65	Census 2011
Rate			
Hill Janajati & Dalit	88 %	93%	Census 2011
Per Capita Income	\$922	\$1894	National Per
			Capita Income:
			\$1160
Adult Literacy Rate	63 %	79.68	Census 2011
Popn Under Poverty Line	26 %	7.60%	Nat 23.48%
Persons with Disability	3%	1.10%	Nat1.94%

Table 3. Demographics of dolakha and al	alampu
---	--------

Source: Census 2011.

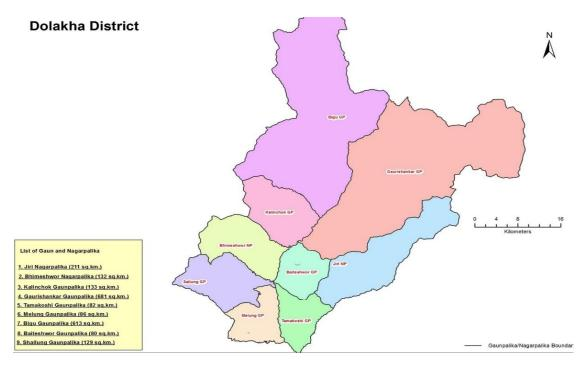


Figure 3. Map of the study area – bigu municipality

#### Source: MoHA 2018

Disasters occurrences damage the individual house, cattle, grains, family member etc. The community faces this problem almost every year and has to cope with the impact of the disaster within their immediate family groups. This means rebuilding their livelihood and house on their own. The mega earthquake of 2015 damaged all the houses within community, in 2016, Landslides damaged more than 20 houses and in 2017, fire damaged 5 houses. The disaster pattern is incessant and continual with the community managing the disaster impacts on its own.

#### Study population

The study is conducted on targeted population in Alampu and covered the population as mention below:

Sex	HHs Visit	FGD	Stakeholder
Female	10	15	1
Male	25	20	3

# **DOI:** 10.21522/TIJMG.2015.05.01.Art014 **ISSN:** 2520-310X

## Study duration

of research	
frame	
. Time	
ole 4	
Tat	

Month	Febr	February			March	ch			April	I			May	
Week	F	TT	TTT		Ļ	TT	III		F	TT	L L L	TV	F	II
Activities	L	11	Ш	T V	T	H	Ш	TV	-	II	TIT	1	T	П
Finalization Of Guide														
Submission for Approval														
Finalization of Research Topic														
Research Proposal														
Submission of Research														
Proposal														
Questionnaire Field testing														
Data Collection														
Data Analysis														
Report Writing														
Submission of Report														

#### Sampling method

Based on the nature of the study and the time frame, 95% confidence level has been considered with 5% confidence interval and P values as 10%. The formula below was used for calculation of the sample size.

Sample Size (SS) = 
$$\frac{Z^2 p(1-p)}{c^2}$$

Here,

Z = 95% confidence level

p = percentage picking a choice, expressed as decimal (15% used)

c = 5% confidence interval

Correction for Finite Population

new SS = 
$$\frac{SS}{1 + \frac{SS - 1}{pop}}$$

Pop =population

#### Sample size

The methodology for identifying the sample and determining the sample size for the household survey was agreed with the Guide to undertake the research assessment in Alampu. The sample size was calculated (confidence level 95%, confidence interval 5% with P value assumed at 10%) from the total households. The total sample size has been calculated to be 35 households.

#### **Study tools**

The research is consisted of the activities given below and supplemented by analysis of literature review, household survey and other secondary sources. The key activities undertaken is the household survey, Key Informant Interview with the stakeholders of Alampu.

- Field level consultations
- Community visits
- Interviews Stakeholders
- Household Survey
- Sharing workshop
- Collection of Data
- Community Visits

Communities were visited in the Alampu during the field assessment. Focus Group Discussions, Key Informant Interviews and observation of the DRR physical infrastructures were carried out. The consultations through the group discussions and interviews were focused on community support during disasters to manage disaster response and to review the patterns of disaster occurrences and utilised checklists prepared before the visit during the community consultations. Informal conversations were held with community members during the household visits. In addition to this, during the quantitative survey additional key informant interviews and household visits were also conducted.

#### Household survey

A quantitative household survey was conducted through android applications. This survey will quantify HHs responses in terms of their perception on DRR occurrence and management. This will be useful to comprehend the effectiveness and appropriateness of the disaster management.

#### Data analysis

The data analysis of research is collected through digital data collection tool package and analysis is carried out in statistical package - SPSS using the regression and correlation methods.

Mobile application: l used digital data gathering (DDG) system to collect the required data from the field. This resulted in minimizing the errors, save substantial time and improve reliability of data. Questionnaires were developed on the KOBO application which is a free online portal. Surveys was designed and made available to download as an android application.

## **DOI:** 10.21522/TIJMG.2015.05.01.Art014 **ISSN:** 2520-310X

#### Results

#### Hazard mapping

As per field assessment and PRA, the hazard identified and rank the top 10 hazards of Alampu VDC. The first ranked hazard is earthquake which may occurred once and have highest impact in community rather than other.

#### Hazard cause and impact

As per field assessment, the understanding of community for different disaster and their impact shared by community. Mostly the hazard cause is Natural and some of hazard were occurred by manmade. The impact of hazard somehow interrelated with each other.

Hazard	Earthquake	Fire	Landslide	Lighting	Wind	Dryness	Hailstorm	Wild Animal	Flood	Snowfall	Epidemic
Earthquake	x										-
Fire	×	×									
Landslide	x	×									
Lighting	х	х									
Wind	×	×	×								
Dryness	x	x	x	х							
Hilestone	x	x	x	х	×						
Wild											
Animal	x	x	x	х	×						
Flood	х	х	х	х	×	х	х				
Snowfall	×	×	×	×	×	×	×	×			
Epidemic	x	x	x	х	×	x	х	×	x		
Number	10	9	8	7	Ó	5	4	3	2	1	0
Rank	First	Second	Third	Fourth	Fifth	Sixth	Seventh	Eighth	Ninth	Tenth	Eleventh

S.No.	Hazard	Cause	Impact
1	Earthquake	Geological cause     Natural Hazard     Lack of awareness	Casualities and Injury     Damage of Houses and Community Infrastructure     Landalide     Drying of Water Resources
2	Fire	Lighting     Lack of awareness     Wind and dryness     mangement of fire	<ul> <li>Lack of drinking water</li> <li>Damage forest and house Epidemic</li> </ul>
3	Landslide	Eartfoquike     Deforentation     Heavy Rain     Lack of awareness     Unplanned construction of road	Casualities and injury     Loss of Livestock and assets     Impact on Manural resource     Damage in agriculture land     Damage in school and psychosocial effect to students
4	Lighting	<ul> <li>Natural hazard</li> </ul>	Casualties and Injury     Loss of Livestock and assets     Fire
5	Wind	<ul> <li>Natural Hazard</li> </ul>	Casualities and Injury     Loss of Livestock     Fire     Damage house
6	Dryness	Earthquake     Deforestation     Natural hazard	Damage in harvest     Epidemic     Lack of drinking water
7	Hail	<ul> <li>Natual hazard</li> </ul>	<ul> <li>Damage of harvest</li> <li>Impact on Livestock</li> </ul>
8	Wild Animal	<ul> <li>Deforestation</li> <li>Hunting of animal</li> </ul>	damage the harvest     Human causalities     livestock casualities
ç	Flood	Heavy Rain     Settlement near basin of river     Unplanned construction of road     congested land	Casualites and layury     less of assets and house     agriculture land damage     deforestation     Natural resources damage
10	Snowfall	<ul> <li>Natural cause</li> </ul>	<ul> <li>loss of harvest</li> <li>impact on livestock</li> </ul>
11	Epidemic	Environment sanitation     Lack of Sanitation     Natural Hazard	Casualties     Diseases Spreading

#### **Table 6.** Hazard cause and impact

#### Possible preventive measures

As per assessment, the community identified the possible measures for hazards and that were selfmanage by community rather than looking resources from other stakeholders.

S.No.	Hazard	Possible Measures
		Construction of damage houses of Earthquake 2015
		Safe house construction guideline
1	Earthquake	Earthquake awareness
	•	Trained on Search and rescue
		Trained person on First Aid
		Go bag in each house
		Place the match box and other petroleum product far from children
2	Fire	Safety measures to be taken during kitchen
		Fire boundary in forest
		Public awareness
		Geological study on crack hills
3	Landslide	Forestation
5	Lanushue	Protect landslide prone area with gabion wire
		Provide the way of rain water
		Public awareness
4	Lighting	Management of electrical circuits and wiring in house
		Earthing in house
	Wind	Construction of damage houses of Earthquake 2015
		Temporary shelter needs to be change in permanent shelter
5		Near School and house prevent tree
		During wind stay in safe place
		During wind switch off electric line
6	Dryposs	Tree plantation
U	Dryness	Protection of Natural resources
		Safe location identified
7	Hail	Identification of seeds which is appropriate to climate and
		weather
8	Wild Animal	Boundary in forest
0	vv nu Ammai	Control of wild animal
		Flood prone area protect with gabion wire
9	Flood	Public awareness
		Tree plantation
		Identification of safe location
10	Snowfall	Identification of seeds which is appropriate to climate and weather
		Environmental sanitation
11	Epidemic	Waste management
	- <b>F</b>	Management of communicable disease outbreak

 Table 7. Preventive measures

#### Hazard timeline

As per assessment, most of the disaster were occurred frequently in community and impact the human and physical infrastructure both as well as stakeholders identified that response immediately to the hazard.

#### **DOI:** 10.21522/TIJMG.2015.05.01.Art014 **ISSN:** 2520-310X

#### Table 8. Hazard Timeline

Hazard	Date			Damage and Impact	III-lain - Ctalachaldan	
		H	uman	Physical	Helping Stakeholder	
		Death Injured				
Earthquake	1935	Yes	Yes	Damaged all houses and community building		
Earthquake	1971	Yes	Yes	Damaged all houses and community building	1	
Landslide	1985	No	No		]	
Flood	1985	1	No	Damaged houses, loss of livestock and water resources	Community itself manage the disaster Provide first aid through herbs available in their own community Collection of emergency fund and support to the affected houses	
Fire	1986	No	No	damage houses, livestock shed and forest		
Fire	1989	No	No	damage houses, livestock shed and forest		
Dryness	1992	No	No	loss of harvest		
Landslide	1998	No	No			
Fire	1998	No	No	damage houses, livestock shed and forest		
Epidemic	1996	Yes	No	Dysentery before 1996 in every year		
Fire	2008	No	No	damage houses, livestock shed and forest		
Lighting	2014	2	No		Contribution of community to construct house and recovery their loss through	
Earthquake	2015	4	9	Damaged all houses and community building	hazard	
Fire	2015	No	No	damage houses, livestock shed and forest		
Wind	Regular	No	No	Damaged roofing of houses and community building	]	
Landslide	Regular	No	No			
Hailstorm	Regular	No	No	loss of harvest		
Lighting	Regular	Yes	No			
Wild Animal	Regular	No	No	loss of harvest and human injury		
Earthquake	Regular	No	No	trimer		

#### Discussion

Based on the research, the new federal structure for GoN for managing disaster establish in 2017 in Nepal.

#### Disaster risk reduction & management organogram

As per new structure introduce by GoN, the member for each committee are follows:

#### • Disaster risk reduction and management council member

- 1. Prime Minister Chairperson
- 2. GoN Concern Ministers Member
- 3. Central Constitution Assembly Political parties Member
- 4. Province Chief Minister Member
- 5. National Planning Commission Vice-Chairperson Member
- 6. GoN Secretary Member
- 7. Nepal Army Member
- 8. Ministry Secretary Member
- 9. DRR Expert (3 person out of them 1 female) Member
- 10. Executive Officer Member Secretary

Note: The council duration is 5 years after formation and Overall responsible for DRR & Management

#### • Executive committee member

- 1. MOHA Chairperson
- 2. Minister of MoFALD, MOUD, MoH Member
- 3. Secretary of Concern Ministry Member
- 4. Secretary of Prime Minister Office Member
- 5. Nepal Army Member
- 6. Nepal Police, Arm Police Force, CBI Member
- 7. Executive Director of Nepal Rastiya Bank Member
- 8. Chairperson of Nepal Telecom Cooperation Member
- 9. Member Secretary of SWC Member
- 10. Chairperson of Chamber of Commerce Nepal Member

- 11. Chairperson of NRCS Member
- 12. Chairperson of Nepal Industry & Cottage Member
- 13. Executive Officer Secretary member
- National DRR and Management Authority: Under MOHA
- Province DRR and Management Committee: Chaired by Province Chief Minister and Member will be concern ministry
- District & Local Disaster Management Committee
- 1. District Administration Office Chairperson
- 2. District Coordination Committee Member
- 3. Urban & Rural Municipality Chairperson and Vice-Chairperson Member
- 4. District level Health Office Member
- 5. GoN, Security Force (Army, APF, Police) Member
- 6. District level Infrastructure & Social Development Office Chief Member
- 7. National level Political Parties Member Member
- 8. NRCS Member
- 9. Nepal Journalist Association Member
- 10. Chamber of Industry and Cottage, District Chapter Member
- 11. CDO Appointed Officer Member secretary

• Local Disaster Management Committee: Chaired by Rural/Urban Municipality Chairperson or Executive Officer

#### • Central Level Disaster Management Fund

- 1. GoN, Emergency Fund
- 2. Donated, GIK from Individual, Donor, Organization
- 3. Foreign Aid, Loan etc
- 4. Other Resource

These are the selected members for committees to manage disaster from grassroot level to national level. The GoN introduce the level of emergency through occurrence of disasters.

Likelihood					
5 Almost					
certain					
4 Likely					
3 Possible					
2 Unlikely					
1 Rare					
Impact	1 Insignificant	2 Minor	3 Moderate	4 Major	5 Catastrophic

#### Figure 7. Level of emergency

High-risk condition with highest priority for prevention, mitigation and contingency planning (immediate action)

Moderate to high-risk condition with risk addressed by prevention, mitigation and contingency planning (prompt action)

Risk condition sufficiently high to give consideration for further prevention, mitigation and contingency planning (planned action)

Low-risk condition with additional prevention, mitigation contingency planning (advisory in nature)

#### Conclusions

Based on the findings, the research concluded that community need to more focus on preparedness because after earthquake 2015 they got opportunity for making hazard prevented private, community and school buildings. The community have right time for preparedness of hazard for future. The norms,

### **DOI:** 10.21522/TIJMG.2015.05.01.Art014 **ISSN:** 2520-310X

values and policies of the government were followed during formulating and implementing the preparedness action plan. The research supported DMC to develop the LDRMP action plan and shared with ward for endorse in rural municipality. The LDRMP cover overall preparedness actions and hazard wise actions plan which need to implement by Alampu DMC (which is attached as Annexure).

The research findings show hazards frequency, time frame of occurrence, impact, calendar of disaster and season, local resources available in community and preparedness actions. The research is supported Alampu DMC to develop their capacity on DRR.

#### Salient recommendations on the problems studied

The recommendation of research focuses on preparedness of disaster to decrease the impact. The recommendations for preparedness are as follows,

- It is seeming that most of the hazards were occurred frequently in community and DMC committee need to safe locations.
- The DMC should focus on action plan of preparedness which is agreed in LDRMP for preparedness.
- Disaster related materials have to be produced and disseminated with visual-digital images.
- Potential pocket areas have to be promoted with intensive support, organic production, branding and market linkage.
- The coordination with the government and stakeholders to provide support on preparedness actions.
- HHs level preparedness plan need to be introduce for HHs level preparedness
- In providing trainings, visual documents using could be more effective to make them visualize and then realize for change.
- Under constructed private, community and schools should be constructed through guideline of hazard preparedness introduce by GoN.
- Public awareness i.e. holding board, poster, radio message and Notice board need to install for awareness of different hazards
- Deployment of 1 focal person for DRR from ward office to make day to day communication with NEOC
- Community level management committee need to be formed and build capacity of them for preparedness
- DMC need to update the safety and first aid kits for better preparedness and maintenance of safety equipment.

#### Summary of the project report

The research is conducted in Bigu Rural Municipality Ward Number 6 of Alampu and mainly focus on the DRR preparedness, response and recovery actions. After the research outcome were:

- Ranking of Hazards of community and identified the top 10 hazards which impacted the community
- Hazards causes and their impact within community and their possible management by community themselves
- The calendar of different hazards occurrence and timeframe as well as the seasonal calendar of 30 years ago and now.
- The resource mapping shows the local resources available within community and the status of resources were identified.
- Mapping of local and district headquarter stakeholders in diagram for coordination during responses.
- The vulnerability mapping shows that communities who are vulnerable with hazards and how they need to preparedness
- The LDRMP introduce in DMC with detail action plan of each hazards for future and endorse through RM meeting for budget allocation.

The research conducted with discussion with different stakeholders in local level, Ward Leader, HP, Police Office and district level with NRA, DCC, DEO as well as community individuals through HHs visit.

#### Reference

[1]. Department for international Development of Government of UK in Nepal http://www.dfid.gov.uk/

[2]. GON, 2013., National Disaster Response Framework, Ministry of Home Affairs, Kathmandu, Nepal

[3]. Government of Nepal, Department of Mines and Geology, National Seismological Centre, Nepal http://www.seismonepal.gov.np/

[4]. Government of Nepal, National Emergency Operation Centre, Kathmandu http://neoc.gov.np/en/

[5]. HFA, 2008., Ministry of Home Affairs (MoHA) Nepal: National progress report on the implementation of the Hyogo Framework for Action (2007-2009). Kathmandu: MoHA.

[6]. HFA, 2011., Ministry of Home Affairs (MoHA) Nepal: National progress report on the implementation of the Hyogo Framework for Action (2009-2011). Kathmandu: MoHA.

[7]. HFA, 2015., Ministry of Home Affairs (MoHA) Nepal: National progress report on the implementation of the Hyogo Framework for Action (2013-2015). Kathmandu: MoHA.

[8]. IFRC, 2011., Analysis of legislation related to disaster risk reduction in Nepal, International Federation of Red Cross and Red Crescent Societies, Geneva.

[9]. S. Jones., et. al. 2014., Governance struggles and policy processes in disaster risk reduction: A case study from Nepal, available at: http://www.sciencedirect.com/science/article/pii/S0016718514001687

[10]. UNDP, 2015., An Overview of Ten Year's Progress of Implementation of Hyogo Framework for Action (HFA): 2005-2015 in Nepal - Prepared by UNDP for MOHA, January 2015.

[11]. UNISDR, 2015., HFA monitoring and review through a multi stakeholder engagement process, 2013 – 2015
[12]. United National Office for Disaster Risk Reduction - https://www.unisdr.org/

<sup>vii</sup>http://www.nursingworld.org/MainMenuCategories/ANAMarketplace/ANAPeriodicals/OJIN/TableofContents /Volume112006/No3Sept06/tpc31\_516086.html

<sup>&</sup>lt;sup>i</sup> http://drrportal.gov.np/risk-profile-of-nepal

<sup>&</sup>lt;sup>ii</sup> Ministry of Home Affairs (Government of Nepal)

iii http://kathmandupost.ekantipur.com/news/2017-08-14/disastrous-disaster-preparedness.html

<sup>&</sup>lt;sup>iv</sup> https://www.preventionweb.net/countries/npl/data/

<sup>&</sup>lt;sup>v</sup> http://www.ifrc.org/Global/Documents/Secretariat/201610/WDR%202016-FINAL\_web.pdf

vi http://media.ifrc.org/ifrc/what-we-do/disaster-and-crisis-management/disaster-preparedness/

viii http://www.ifrc.org/en/what-we-do/disaster-management/

ix https://www.citypopulation.de/php/nepal-mun-admin.php?adm2id=2203